## NINE MILE CORNER

A PORTION OF THE NORTHEAST QUARTER OF SECTION 34

AND THE SOUTHEAST QUARTER OF SECTION 27

TOWNSHIP 1 NORTH, RANGE 69 WEST OF THE 6TH PRINCIPAL MERIDIAN,

TOWN OF ERIE, COUNTY OF BOULDER, STATE OF COLORADO.

11 LOTS, 9 TRACTS — 47.63 ACRES (2,074,772 SQ. FT.)

MS-001118-2019

#### CERTIFICATE OF DEDICATION AND OWNERSHIP

KNOW BY ALL MEN THESE PRESENTS THAT THE UNDERSIGNED, BEING ALL THE OWNERS, MORTGAGEES, OR LIEN HOLDERS OF CERTAIN LANDS IN THE TOWN OF ERIE, COUNTY OF BOULDER, COLORADO, DESCRIBED AS FOLLOWS:

A PORTION OF THE NORTHEAST QUARTER OF SECTION 34 AND THE SOUTHEAST QUARTER OF SECTION 27, TOWNSHIP 1 NORTH, RANGE 69 WEST OF THE SIXTH PRINCIPAL MERIDIAN, TOWN OF ERIE, COUNTY OF BOULDER, STATE OF COLORADO, MORE PARTICULARLY DESCRIBED AS FOLLOWS:

BASIS OF BEARINGS: BEARINGS ARE BASED ON THE SOUTH LINE OF THE NORTH HALF OF THE NORTHEAST QUARTER OF SECTION 34 AND MONUMENTED ON THE WEST BY A 3-1/4" ALUMINUM CAP STAMPED "PLS 38064" IN A RANGE BOX FOR THE CENTER-NORTH 1/16 CORNER OF SECTION 34, AND MONUMENTED ON THE EAST BY A 3-1/4" ALUMINUM CAP STAMPED "PLS 16406" FOR THE NORTH 1/16TH CORNER COMMON TO SECTIONS 34 AND 35, AND IS ASSUMED TO BEAR S89\*54'51"W.

COMMENCING AT SAID CENTER-NORTH 1/16 CORNER OF SAID SECTION 34;

THENCE WITH SAID SOUTH LINE OF THE NORTH HALF OF THE NORTHEAST QUARTER OF SAID SECTION 34, N89°54'51"E A DISTANCE OF 57.27 FEET TO A POINT ON THE EAST RIGHT OF WAY LINE OF NORTH 107TH STREET, SAID POINT BEING THE POINT OF BEGINNING;

THENCE WITH SAID EAST RIGHT OF WAY LINE OF NORTH 107TH STREET, NO0°23'00"W A DISTANCE OF 1,388.64 FEET TO A POINT ON THE SOUTH RIGHT OF WAY LINE OF ARAPAHOE ROAD AND A POINT OF NON-TANGENT CURVE TO THE RIGHT;

THENCE WITH SAID RIGHT OF WAY LINE OF ARAPAHOE ROAD AND SAID NON-TANGENT CURVE TO THE RIGHT THROUGH A CENTRAL ANGLE OF 23\*39'37", HAVING A RADIUS OF 80.50 FEET, AN ARC LENGTH OF 33.24 FEET, AND WHOSE CHORD BEARS N66\*05'34"E, A CHORD DISTANCE OF 33.01 FEET.

THENCE CONTINUING WITH SAID RIGHT OF WAY LINE, N77°55'23"E A DISTANCE OF 31.39 FEET;

THENCE CONTINUING WITH SAID RIGHT OF WAY LINE N64°30'37"E A DISTANCE OF 166.81 FEET;

THENCE CONTINUING WITH SAID RIGHT OF WAY LINE N87°36'30"E A DISTANCE OF 521.75 FEET;

THENCE CONTINUING WITH SAID RIGHT OF WAY LINE S50°58'13"E A DISTANCE OF 81.70 FEET;

THENCE CONTINUING WITH SAID RIGHT OF WAY LINE, S75°07'26"E A DISTANCE OF 67.64 FEET;

THENCE CONTINUING WITH SAID RIGHT OF WAY LINE, S68°54'48"E A DISTANCE OF 154.47 FEET;

THENCE CONTINUING WITH SAID RIGHT OF WAY LINE, S65°50'20"E A DISTANCE OF 12.93 FEET TO A POINT OF CURVATURE TO THE LEFT;

THENCE CONTINUING WITH SAID RIGHT OF WAY LINE AND SAID CURVE TO THE LEFT THROUGH A

CENTRAL ANGLE OF 16°39'46", HAVING A RADIUS OF 960.68 FEET, AN ARC LENGTH OF 279.39 FEET, AND WHOSE CHORD BEARS S72°25'40"E, A CHORD DISTANCE OF 278.40 FEET;

THENCE CONTINUING WITH SAID RIGHT OF WAY LINE, S89°58'35"E A DISTANCE OF 355.68 FEET;

THENCE DEPARTING WITH SAID PROPOSED SOUTH RIGHT OF WAY LINE, SOO 126 A DISTANCE OF 439.93 FEET:

THENCE N89°58'23"W A DISTANCE OF 252.20 FEET;

THENCE SOO°00'29"E A DISTANCE OF 846.36 FEET TO A POINT ON THE SOUTH LINE OF THE NORTH HALF OF THE NORTHFAST QUARTER OF SAID SECTION 34:

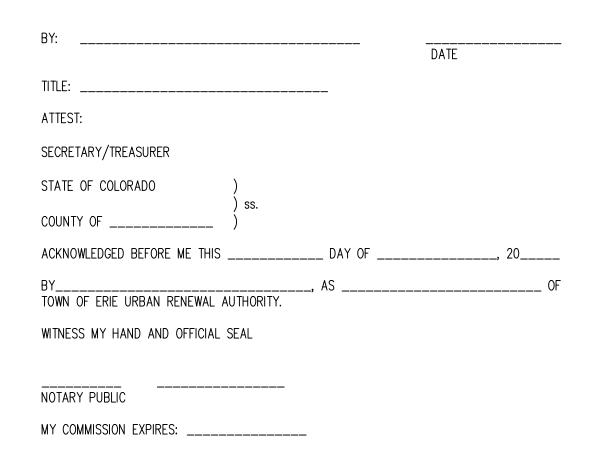
HALF OF THE NORTHEAST QUARTER OF SAID SECTION 34;

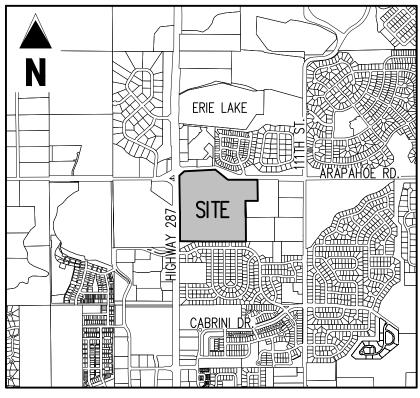
THENCE S89°54'51"W, ALONG SAID SOUTH LINE OF THE NORTH HALF OF THE NORTHEAST QUARTER OF SAID SECTION 34, A DISTANCE OF 1377.41 FEET TO THE POINT OF BEGINNING.

CONTAINING 47.63 ACRES (2,074,772 SQUARE FEET), MORE OR LESS.

HAVE BY THESE PRESENTS LAID OUT, PLATTED AND SUBDIVIDED THE SAME INTO LOTS, BLOCKS, TRACTS, RIGHT OF WAY AND EASEMENTS AS SHOWN HEREON UNDER THE NAME AND SUBDIVISION OF NINE MILE CORNER. THE RIGHT OF WAY AND EASEMENTS SHOWN HEREON ARE DEDICATED AND CONVEYED TO THE TOWN OF ERIE, COLORADO, IN FEE SIMPLE ABSOLUTE, WITH MARKETABLE TITLE, FOR PUBLIC USES AND PURPOSES AS SHOWN HEREON.

### OWNER / MORTGAGEE / LIEN HOLDER SIGNATURE: TOWN OF ERIE URBAN RENEWAL AUTHORITY





 $\frac{\text{VICINITY MAP}}{1" = 2000'}$ 

#### SHEET INDEX

SHEET 1 COVER / NOTES / DEDICAITON
SHEET 2 BOUNDARY & UTILITY EASEMENTS
SHEET 3 BOUNDARY & ACCESS EASEMENTS

SHEET 4 LINE / CURVE TABLES
SHEET 5 EXISTING DITCH EASEMENT (TO BE VACATED)

# TRACT SUMMARY CHART RACT AREA USE MAINTENANCE 4.29 AC. LANDSCAPE BUFFER OWNER 0.16 AC. LANDSCAPE BUFFER OWNER 1.0.74 AC. LANDSCAPE BUFFER OWNER 2.0.20 AC. LANDSCAPE BUFFER OWNER 1.17 AC. DRAINAGE EASEMENT OWNER 1.17 AC. DRAINAGE EASEMENT OWNER 1.02 AC. DRAINAGE EASEMENT OWNER 0.70 AC. DRAINAGE EASEMENT OWNER 0.70 AC. DRAINAGE EASEMENT OWNER 0.59 AC. LANDSCAPE BUFFER OWNER

LAND	SUMMARY CH	HART
TYPE	AREA	% OF TOTAL AREA
RESIDENTIAL LOTS	11.67 AC.	25%
COMMERCIAL LOTS	25.97 AC.	55%
TRACTS	9.57 AC.	20%
PUBLIC ROW	0.42 AC.	1%

#### GENERAL NOTES

- THIS SURVEY WAS BASED ON THE TITLE COMMITMENT/REPORT BY LAND TITLE GUARANTEE COMPANY, FILE NO.: ABZ70471321-16 WITH AN EFFECTIVE DATE OF JANUARY 22, 2020 AT 5:00 PM, AND DOES NOT CONSTITUTE A TITLE SEARCH BY THIS SURVEYOR FOR OTHER EASEMENTS AND/PR EXCEPTIONS.
- 2) FIELD WORK WAS COMPLETED ON: JANUARY 5, 2020.
- BASIS OF BEARING: BEARINGS ARE BASED ON THE NORTH LINE OF THE NORTHEAST QUARTER OF SECTION 34 AND MONUMENTED ON THE WEST BY A 2.5" ALUMINUM CAP STAMPED "PLS29752" IN A RANGE BOX FOR THE NORTH 1/4 CORNER OF SECTION 34, AND MONUMENTED ON THE EAST BY A 2.5" ALUMINUM CAP STAMPED "PLS12405" FOR THE NE CORNER OF SECTION 34, AND IS ASSUMED TO BEAR S 89\*58'01" E.
- 4) PER THE FEMA FLOOD INSURANCE RATE MAPS (FIRM), MAP NO. 08013C0438J, HAVING AN MAP REVISED DATE OF DECEMBER 18, 2012, INDICATES THE SUBJECT PROPERTY TO BE DESIGNATED AS ZONE X OUTSIDE 0.2% CHANCE OF FLOOD. THIS SURVEY MAKES THIS STATEMENT BY GRAPHIC PLOTTING ONLY. THE SURVEYOR RECOMMENDS A FLOOD STUDY IF MORE INFORMATION IS REQUIRED.
- 5) ALL LINEAL MEASUREMENTS SHOWN ARE GROUND DISTANCES AND U.S. SURVEY FEET.
- 6) EASEMENTS AND PUBLIC DOCUMENTS SHOWN OR NOTED ON THIS MAP WERE EXAMINED AS TO LOCATION AND PURPOSE AND WERE NOT EXAMINED AS TO RESTRICTIONS, EXCLUSIONS, CONDITIONS, OBLIGATIONS, TERMS OR AS THE RIGHT TO GRANT THE SAME.
- 7) CAUTION: THE SURVEYOR PREPARING THIS MAP WILL NOT BE RESPONSIBLE FOR, OR LIABLE FOR, UNAUTHORIZED CHANGES TO OR USES OF THIS MAP. ALL CHANGES TO THIS EXHIBIT MUST BE APPROVED IN WRITING BY THE SURVEYOR IN CHARGE.
- 8) NOTICE: ACCORDING TO COLORADO LAW, YOU MUST COMMENCE ANY LEGAL ACTION BASED UPON ANY DEFECT IN THIS SURVEY WITHIN THREE YEARS AFTER YOU FIRST DISCOVER SUCH DEFECT. IN NO EVENT MAY ANY ACTION BASED UPON ANY DEFECT IN THIS SURVEY BE COMMENCED MORE THAN TEN YEARS FROM THE DATE OF THE CERTIFICATION SHOWN HEREON.
- UTILITY EASEMENTS, LABELED HEREON, SHALL BE GRANTED FOR THE INSTALLATION AND MAINTENANCE OF SANITARY SEWER LINES, WATER LINES, STORM DRAINAGE FACILITIES, AND FOR THE BENEFIT OF THE APPLICABLE UTILITY PROVIDERS FOR THE INSTALLATION, MAINTENANCE, AND ALL NECESSARY AND CONVENIENT APPURTENANCES THERETO, TOGETHER WITH A PERPETUAL RIGHT OF INGRESS AND EGRESS FOR INSTALLATION, MAINTENANCE, AND REPLACEMENT OF SUCH LINES AND APPURTENANCES. SAID EASEMENTS AND RIGHTS ARE TO BE UTILIZED IN A RESPONSIBLE AND PRUDENT MANNER.
- 10) A PERPETUAL EASEMENT OVER AND ACROSS ALL LOTS AND TRACTS SHALL BE GRANTED FOR EMERGENCY PUBLIC ACCESS; SAID EASEMENT BEING SUBJECT TO RESTRICTIONS AND REQUIREMENTS OF THE TOWN OF ERIE MUNICIPAL CODE.
- THE EXISTING SOUTH BOULDER CANYON IRRIGATION DITCH EASEMENT DESCRIBED IN RECEPTION NUMBER 913694 WILL BE VACATED, AND THE NEW PROPOSED EASEMENT SHOWN HEREON WILL BE DEDICATED PURSUANT TO A SEPARATE AGREEMENT AND ITS AMENDMENT, RECEPTION NUMBERS \_\_\_\_\_\_ & \_\_\_\_\_\_.
- THE OWNER OF THE LANDS DESCRIBED HEREIN, ARE RESPONSIBLE FOR THE MAINTENANCE AND OPERATION OF ALL DRAINAGE EASEMENTS SHOWN HEREON AND RELATED DRAINAGE FACILITIES, AS PROVIDED IN THE TOWN OF ERIE ENGINEERING STANDARDS AND SPECIFICATION, AS AMENDED. THE OWNER GRANTS THE TOWN OF ERIE A PERPETUAL RIGHT OF INGRESS AND EGRESS FROM AND TO ADJACENT PROPERTY TO: INSPECT MAINTAIN, OPERATE AND RECONSTRUCT THE DRAINAGE EASEMENTS AND RELATED FACILITIES COVERED BY THE ERIE MUNICIPAL CODE, AS AMENDED; AND TO INSPECT, MAINTAIN, OPERATE AND RECONSTRUCT THE DRAINAGE EASEMENTS AND RELATED FACILITIES, WHEN THE OWNER(S) FAIL TO ADEQUATELY MAINTAIN SUCH DRAINAGE EASEMENTS AND RELATED FACILITIES, WHICH INSPECTION, MAINTENANCE, OPERATION AND RECONSTRUCTION SHALL BE AT THE COST OF THE OWNER(S).
- 13) AN EASEMENT IS HEREBY GRANTED OVER TRACTS C1, C2, D, E, AND F FOR PLACEMENT, USE, AND MAINTENANCE OF DEVELOPMENT MONUMENT SIGNAGE.
- 14) THIS PLAT DEDICATES A PUBLIC SERVICE COMPANY OF COLORADO UTILITY EASEMENT FOR ELECTRICAL AND GAS SERVICES THAT IS BLANKET IN NATURE UNLESS/UNTIL OTHERWISE DELINEATED BY A DEDICATED AS—BUILT EASEMENT(S) BY SEPARATE DOCUMENT.
- 15) EASEMENTS ARE DEDICATED ACROSS ALL TRACTS FOR PUBLIC PEDESTRIAN AND BICYCLE U.S.F.

#### TITLE VERIFICATION STATEMENT

WE LAND TITLE GUARANTEE COMPANY, DO HEREBY CERTIFY THAT WE HAVE EXAMINED THE TITLE OF ALL LAND PLATTED HEREON AND THAT TITLE TO SUCH LAND IS IN THE DEDICATOR(S) FREE AND CLEAR OF ALL LIENS, TAXES AND ENCUMBRANCES, EXCEPT AS FOLLOWS:

LAND TITLE GUARANTEE COMPANY

	(DATE)	
TITLE:		
ATTEST:		
SECRETARY/TREASURER		
STATE OF COLORADO )		
) SS.		
ACKNOWLEDGED BEFORE ME THIS	DAY OF	, 20
BY	_ AS	·
WITNESS MY HAND AND OFFICIAL SEAL		
NOTARY PUBLIC	·	

#### BOARD OF TRUSTEES APPROVAL CERTIFICATE

THIS PLAT IS TO BE KNOWN AS NINE MILE CORNER IS APPROVED AND ACCEPTED BY RESOLUTION NO. \_\_\_\_\_\_, PASSED AND ADOPTED AT THE REGULAR MEETING OF THE BOARD OF TRUSTEES OF ERIE, COLORADO, HELD ON

THE	DAY OF	 20
MAYOR		 
ATTEST	TOWN CLERK	 

#### SURVEYOR'S CERTIFICATE

I, BRIAN J. DENNIS, A DULY REGISTERED PROFESSIONAL LAND SURVEYOR IN THE STATE OF COLORADO, DO HEREBY CERTIFY THAT THIS PLAT TRULY AND CORRECTLY REPRESENTS THE RESULTS OF A SURVEY MADE ON MAY 1, 2016, BY ME OR UNDER MY DIRECT SUPERVISION AND THAT ALL MONUMENTS EXIST AS SHOWN HEREON; THAT MATHEMATICAL CLOSURE ERRORS ARE LESS THAN 1:50,000 (SECOND ORDER); AND THAT SAID PLAT HAS BEEN PREPARED IN FULL COMPLIANCE WITH ALL APPLICABLE LAWS OF THE STATE OF COLORADO DEALING WITH MONUMENTS, SUBDIVISIONS OR SURVEYING OF LAND AND ALL APPLICABLE PROVISIONS OF THE TOWN OF ERIE UNIFIED DEVELOPMENT CODE.

I ATTEST THE ABOVE ON THIS \_\_\_\_\_\_ DAY OF \_\_\_\_\_, 20\_\_\_\_.

BRIAN J. DENNIS
COLORADO REGISTERED PROFESSIONAL LAND SURVEYOR # 38069



#### CLERK & RECORDER CERTIFICATE

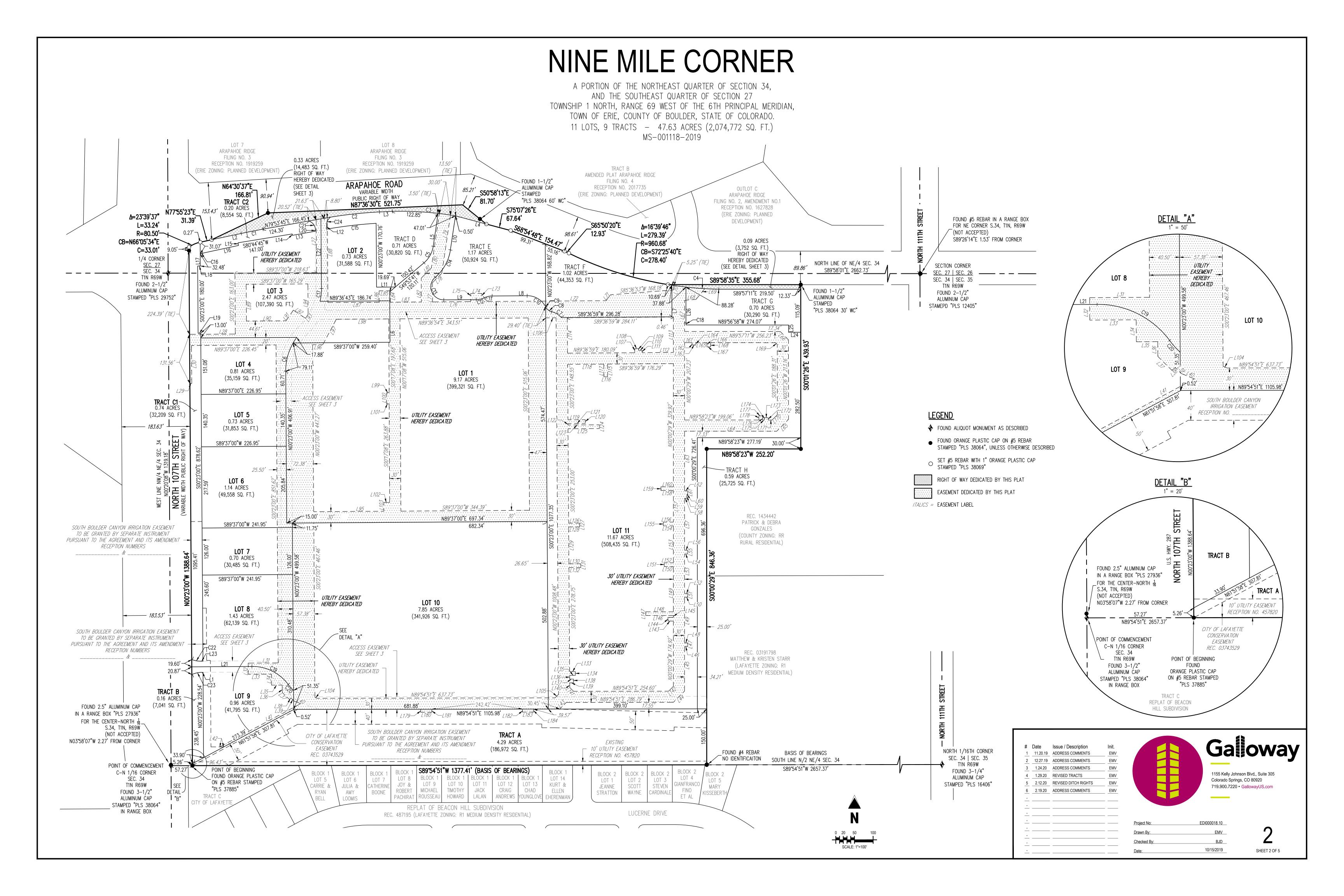
STATE OF COLORADO )
COUNTY OF BOULDER )
I HEREBY CERTIFY THAT THIS PLAT WAS FILED IN MY OFFICE ON THIS DAY
OF, 20 A.D. AND WAS RECORDED AT RECEPTION NUMBER
·
COUNTY CLERK AND RECORDER

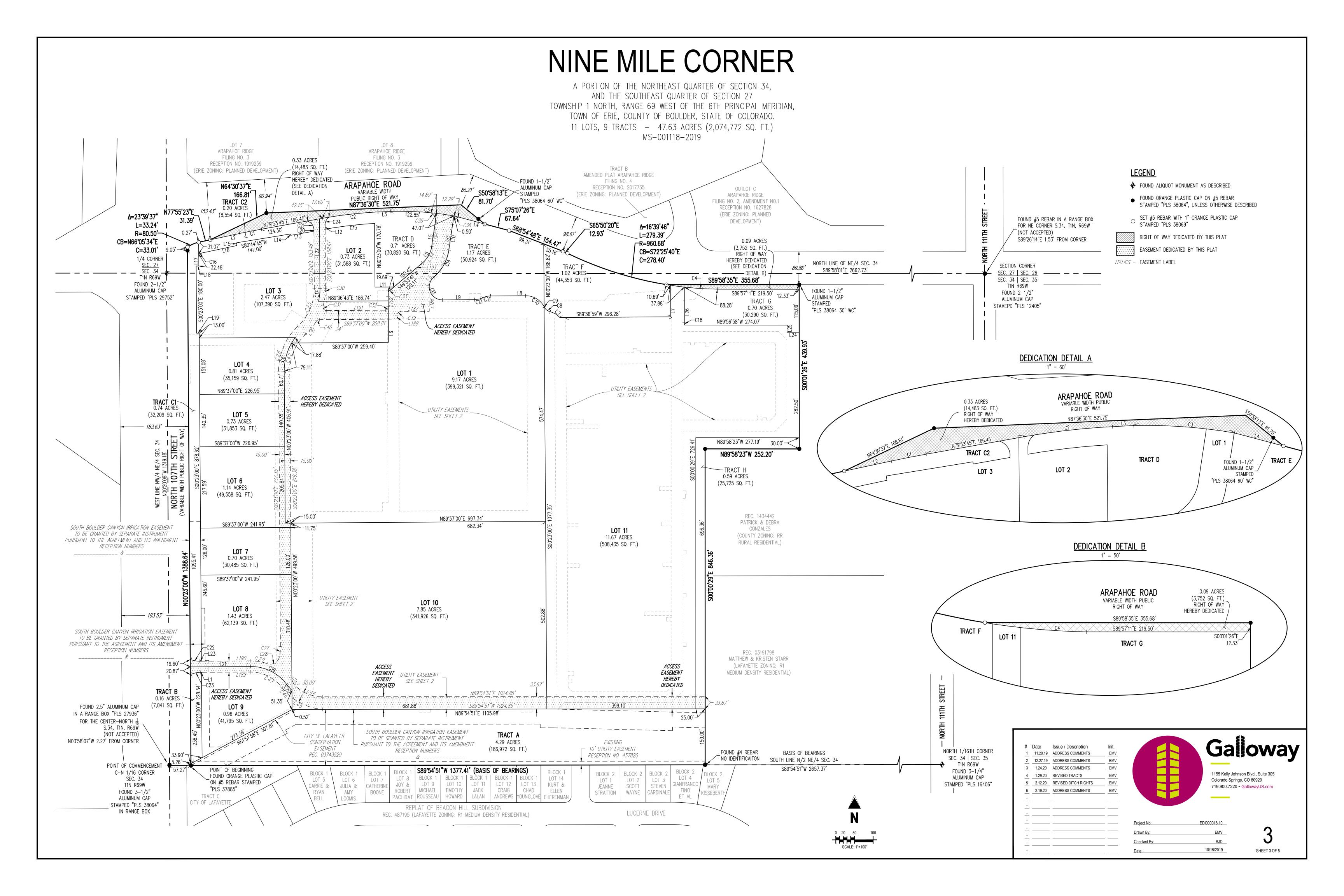
‡	Date	Issue / Description	Init.		Gallowa
1_	11.20.19	ADDRESS COMMENTS	EMV		
2	12.27.19	ADDRESS COMMENTS	EMV		
3	1.24.20	ADDRESS COMMENTS	EMV		
4	1.29.20	REVISED TRACTS	EMV		1155 Kelly Johnson Blvd., Suite 305
5	2.12.20	REVISED DITCH RIGHTS	EMV		Colorado Springs, CO 80920
6	2.19.20	ADDRESS COMMENTS	EMV		719.900.7220 • GallowayUS.com
_					
_					
-					
_				Project No:	EDI000018.10
-				Drawn By:	EMV

Checked By:

10/15/2019

SHEET 1 OF 5





## NINE MILE CORNER

A PORTION OF THE NORTHEAST QUARTER OF SECTION 34,
AND THE SOUTHEAST QUARTER OF SECTION 27
TOWNSHIP 1 NORTH, RANGE 69 WEST OF THE 6TH PRINCIPAL MERIDIAN,
TOWN OF ERIE, COUNTY OF BOULDER, STATE OF COLORADO.
11 LOTS, 9 TRACTS - 47.63 ACRES (2,074,772 SQ. FT.)
MS-001118-2019

LOT /	TRACT LINE	TABLE
LINE TAG #	BEARING	LENGTH (FT)
L1	S89°37'00"W	3.01
L2	N77°55'23"E	80.96
L3	N87°07'04"E	34.45
L4	S75°07'26"E	84.79
L5	S08°28'34"W	89.37
L6	S00°23'00"E	135.42
L7	S00°00'29"E	84.65
L8	S89°37'00"W	93.72
L9	S89°37'00"W	87.00
L10	N08°28'34"E	92.24
L11	N89°37'00"E	50.20
L12	S00°23'00"E	11.55
L13	S79°53'45"W	62.61
L14	N09°15'15"W	3.68
L15	S09°15'15"E	7.35
L16	S77°55'23"W	98.31
L17	S00°23'00"E	63.56
L18	S89°37'00"W	7.00
L19	N89°37'00"E	7.00
L20	S00°23'00"E	3.33
L21	N89°37'00"E	161.16
L22	S00°23'00"E	186.48
L23	S89°37'00"W	5.99
L24	S89°58'25"W	32.85
L25	N00°01'35"W	19.32
L26	N00°00'29"W	95.80

		LOT / TF	RACT CURVE	TABLE	
CURVE TAG #	DELTA	LENGTH (FT)	RADIUS (FT)	CHORD BEARING	CHORD LENGTH (FT
C1	1°58'22"	59.17	1718.50	N78°54'34"E	59.17
C2	7°13'19"	149.30	1184.50	N83°30'25"E	149.20
C3	11°20'11"	170.35	860.98	S85°52'15"E	170.07
C4	8°09'43"	136.85	960.68	S84°50'25"E	136.74
C5	41°25'07"	51.69	71.50	S29°11'07"W	50.57
C6	37°02'48"	96.99	150.00	N18°09'00"E	95.31
C7	34°03'00"	30.61	51.50	N58°48'18"W	30.16
C8	48°46'27"	20.86	24.50	N51°26'35"W	20.23
C9	0°30'19"	0.49	55.50	N27°18'31"W	0.49
C10	62°49'20"	60.85	55.50	N58°58'20"W	57.85
C11	25"15'26"	22.26	50.50	S76°59'17"W	22.08
C12	25"15'26"	21.82	49.50	S76°59'17"W	21.64
C13	139°45'29"	84.15	34.50	N20°30'16"W	64.79
C14	40°53'55"	85.30	119.50	N28°55'31"E	83.50
C15	6°37'44"	133.57	1154.50	S83°16'59"W	133.50
C16	7*28'21"	6.59	50.50	S74°11'13"W	6.58
C17	13°15'55"	34.73	150.00	S06°14'57"W	34.65
C18	13°35'15"	5.70	24.02	N06°46'48"W	5.68
C19	53°39'01"	112.37	120.00	S63°33'30"E	108.30
C20	10°12'35"	21.38	120.00	S41°50'16"E	21.35
C21	73 <b>°</b> 52'36"	32.24	25.00	S37°19'22"E	30.05
C22	21°40'46"	24.59	65.00	N79*32'37"W	24.45
C23	24°32'03"	27.83	65.00	S77°20'59"W	27.62
C24	55°33'13"	24.24	25.00	S27°23'36"W	23.30

LOT /	TRACT LINE	TABLE
LINE TAG #	BEARING	LENGTH (FT)
L27	S00°23'00"E	141.83
L28	S89*37'00"W	122.54
L29	N89°37'00"E	5.00
L30	N00°23'00"W	101.56
L31	S89°37'00"W	80.29
L32	S00°23'00"E	30.00
L33	N89°37'00"E	62.18
L34	S00°23'00"E	29.47
L35	N89°37'00"E	28.61
L36	S00°23'00"E	19.75
L37	S45°23'00"E	26.90
L38	N44°37'00"E	5.83
L39	S45°23'00"E	11.74
L40	S67°53'00"E	18.89
L41	S61°51'58"W	245.52
L42	N89°54'51"E	10.63
L43	N44°37'00"E	24.74
L44	N44°59'31"E	42.81
L45	N00°00'29"W	119.01
L46	N89°59'31"E	8.33
L47	N00°00'29"W	10.00
L48	S89°59'31"W	8.33
L49	N00°00'29"W	122.39
L50	N89°59'31"E	8.33
L51	N00°00'29"W	10.00
L52	S89°59'31"W	8.33
L53	N00°00'29"W	105.69
L54	N89°59'31"E	8.33
1.55		40.00

L55 N00°00'29"W 10.00

L56 S89°59'31"W 8.33

L57 N00°00'29"W 139.16

L59 | N00°00'29"W | 10.00

L61 N00°00'29"W 10.00

L62 | S89°59'31"W | 8.33

L63 N00°00'29"W 159.75

L64 S89°58'23"E 246.72

L65 N45°01'37"E 44.91

L66 N44°57'11"W 31.42

L67 N00°00'29"W 83.31

L68 N85°36'53"E 30.82

L70 S08\*52'46"W 12.02

L71 S37~15'02"W 20.02

L72 | S89°36'58"W | 332.50

L73 N00°23'01"W 21.66

L74 | S89°36'59"W | 30.00

L75 S00°23'01"E 21.66

L76 S89°36'58"W 102.01

L69 N39°13'45"E

6.33

L58 N89°59'31"E

L60 N89°59'31"E

LOT /	TRACT LINE	TABLE		LOT /	TRACT LIN
LINE TAG #	BEARING	LENGTH (FT)		LINE TAG #	BEARING
L77	N00°23'01"W	51.33		L127	S00°23'00"E
L78	N44°36'59"E	35.67		L128	S89°37'00"W
L79	N08°28'34"E	157.54		L129	S00°23'00"E
L80	N08°28'34"E	147.43		L130	N89°37'00"E
L81	N44°36'59"E	38.31		L131	S00°23'00"E
L82	N00°23'01"W	63.76		L132	S89*37'00"W
L83	N89°36'58"E	83.02		L133	N89°37'00"E
L84	S00°23'01"E	30.50		L134	S00°23'00"E
L85	N89°36'59"E	30.00		L135	S89°37'00"W
L86	N00°23'01"W	30.50		L136	S00°23'00"E
L87	N89°36'58"E	137.33		L137	N89°37'00"E
L88	S00°23'00"E	227.31		L138	S00°23'00"E
L89	S00°23'00"E	98.39		L139	S89°37'00"W
L90	N89°37'00"E	106.42		L140	S00°23'00"E
L91	N33°52'39"E	34.43		L141	S45°23'00"E
L92	S56°07'21"E	39.35		L142	N44°59'31"E
L93	N33°28'12"E	12.52		L143	S89°59'31"W
L94	N00°23'00"W	81.70		L144	N00°00'29"W
L95	S89°37'00"W	188.00		L145	N00°00'29"W
L96	N89°37'00"E	27.34		L146	S89°59'31"W
L97	N28°02'58"E	77.09		L147	N00°00'29"W
L98	N89°36'47"E	140.41		L148	N89°59'31"E
L99	S89°42'52"W	6.67		L149	N00°00'29"W
L100	S00°17'08"E	30.00		L150	S89°59'31"W
L101	N89°42'52"E	6.67		L151	N00°00'29"W
L102	S89°42'52"W	15.56		L152	N89°59'31"E
L103	S00"17'08"E	23.54		L153	N00°00'29"W
L104	S67°53'00"E	5.77		L154	S89°59'31"W
L105	N44°37'00"E	13.52		L155	N00°00'29"W
L106	S89*36'59"W	27.65		L156	N89°59'31"E
L107	N00°23'01"W	11.33		L157	N00°00'29"W
L108	N89°36'59"E	10.00		L158	S89°59'31"W
L109	S00°23'01"E	5.00		L159	N00°00'29"W
L110	N89°36'59"E	10.00		L160	N89°59'31"E
L111	S00°23'01"E	6.33		L161	S89°57'11"E
L112	N89°36'59"E	83.40		L162	S00°02'49"W
L113	N00°00'29"W	94.96		L163	S89°57'11"E
L114	S00°23'00"E	94.96		L164	N00°02'49"E
L115	S00°23'01"E	33.83		L165	S89°57'11"E
L116	S89*36'59"W	10.00		L166	S00°02'49"W
L117	N00°23'01"W	33.83		L167	S89°57'11"E
L118	S89°36'59"W	97.00		L168	N00°02'49"E
L119	N89°37'00"E	46.33		L169	S44°57'11"E
L120	S00°23'00"E	10.00		L170	S45°01'37"W
L121	S89*37'00"W	46.33		L171	N89°58'23"W
L122	S00°23'00"E	3.92		L172	N00°01'37"E
L123	N89°37'00"E	84.00		L173	N89°58'23"W
L124	S00°23'00"E	10.00		L174	S00°01'37"W
L125	S89°37'00"W	84.00		L175	N89°58'23"W
L126	N89°37'00"E	29.43		L176	N00°01'37"E
	<u> </u>		j l		

LOT /	TRACT LINE	TABLE	
LINE TAG #	BEARING	LENGTH (FT)	LINE 1
L127	S00°23'00"E	10.00	L1
L128	S89°37'00"W	29.43	L1
L129	S00°23'00"E	98.87	L1
L130	N89°37'00"E	31.83	L18
L131	S00°23'00"E	10.00	L1
L132	S89°37'00"W	31.83	L18
L133	N89°37'00"E	15.33	L18
L134	S00°23'00"E	10.00	L18
L135	S89°37'00"W	15.33	
L136	S00°23'00"E	9.94	
L137	N89°37'00"E	10.33	
L138	S00°23'00"E	10.00	
L139	S89°37'00"W	10.33	
L140	S00°23'00"E	12.49	
L141	S45°23'00"E	14.48	
L142	N44°59'31"E	17.98	
L143	S89°59'31"W	14.56	
L144	N00°00'29"W	10.00	
L145	N00°00'29"W	5.00	
L146	S89°59'31"W	73.95	
L147	N00°00'29"W	10.00	
L148	N89°59'31"E	73.95	
L149	N00°00'29"W	121.08	
L150	S89°59'31"W	24.47	
L151	N00°00'29"W	10.00	
L152	N89°59'31"E	24.47	
L153	N00°00'29"W	99.13	
L154	S89°59'31"W	26.97	
L155	N00°00'29"W	10.00	
L156	N89°59'31"E	26.97	
L157	N00°00'29"W	84.41	
L158	S89°59'31"W	33.33	
L159	N00°00'29"W	10.00	
L160	N89°59'31"E	33.33	
L161	S89°57'11"E	20.23	
L162	S00°02'49"W	6.33	
L163	S89*57'11"E	10.00	
			1

6.33

29.62

11.33

10.00

11.33

6.59

20.04

10.25

6.33

10.00

6.33

5.00

11.33

LINE TAO #	5545010	
LINE TAG #	BEARING	LENGTH (FT)
L177	N89°58'23"W	10.00
L178	S00°01'37"W	11.33
L179	S00°05'09"E	8.00
L180	N89°54'51"E	30.00
L181	N00°05'09"W	8.00
L182	S00°05'09"E	8.00
L183	N89°54'51"E	30.00
L184	N00°05'09"W	8.00

ACCESS EASEMENT LINE TABLE			
LINE TAG #	BEARING	LENGTH (FT)	
L185	S08*28'34"W	68.81	
L186	S00°23'00"E	65.00	
L187	S89°37'00"W	75.73	
L188	S00°23'00"E	10.16	
L189	S8937'00"W	131.16	
L190	S89*37'00"W	131.16	
L191	N89°37'00"E	159.00	
L192	NOO*23'00"W	27.71	
L193	N49°53'41"E	108.80	
L194	N08°28'34"E	65.69	

ACCESS EASEMENT CURVE TABLE					
CURVE TAG #	DELTA	LENGTH (FT)	RADIUS (FT)	CHORD BEARING	CHORD LENGTH (FT)
C25	47°25'46"	111.75	135.00	S2319'53"W	108.59
C26	47°25'46"	136.59	165.00	S2319'53"W	132.72
C27	11 35 16"	27.30	135.00	S05*24'00"W	27.26
C28	97*58'34"	42.75	25.00	S6010'55"W	37.73
C29	19°33′12″	46.07	135.00	N80°36′24″W	45.85
C30	16°26'00"	47.32	165.00	S07*50'00"W	47.16
C31	9718'01"	16.98	10.00	S32*36'00"E	15.01
C32	64°37′23″	11.28	10.00	N31°55′41″E	10.69
C33	50°16'41"	21.94	25.00	N24°45′20″E	21.24
C34	41°25'07"	52.05	72.00	N29*11'07"E	50.92
C35	67*21'14"	29.39	25.00	N25°12'03"W	27.73
C36	61*52'37"	27.00	25.00	S39°24'52"W	25.71
C37	40°53'55"	84.94	119.00	S28*55'31"W	83.15
C38	49°45'29"	30.40	35.00	S24*29'44"W	29.45
C39	90°00'00"	15.71	10.00	S44°37′00″W	14.14
C40	57*44'09"	10.08	10.00	S60°44′55″W	9.66
C41	15°09'55"	43.67	165.00	S39*27'48"W	43.55
C42	47°25'46"	111.75	135.00	S2319'53"W	108.59
C43	47"15'15"	28.87	35.00	S24°00′38″E	28.05
C44	42°21′45″	77.63	105.00	S68*49'08"E	75.88
C45	31°07'59"	88.66	163.17	N69°04'46"W	87.57
C46	15*58'26"	37.64	135.00	N44°43′12″W	37.52
C47	53*39'01"	98.32	105.00	N63*33'30"W	94.77

