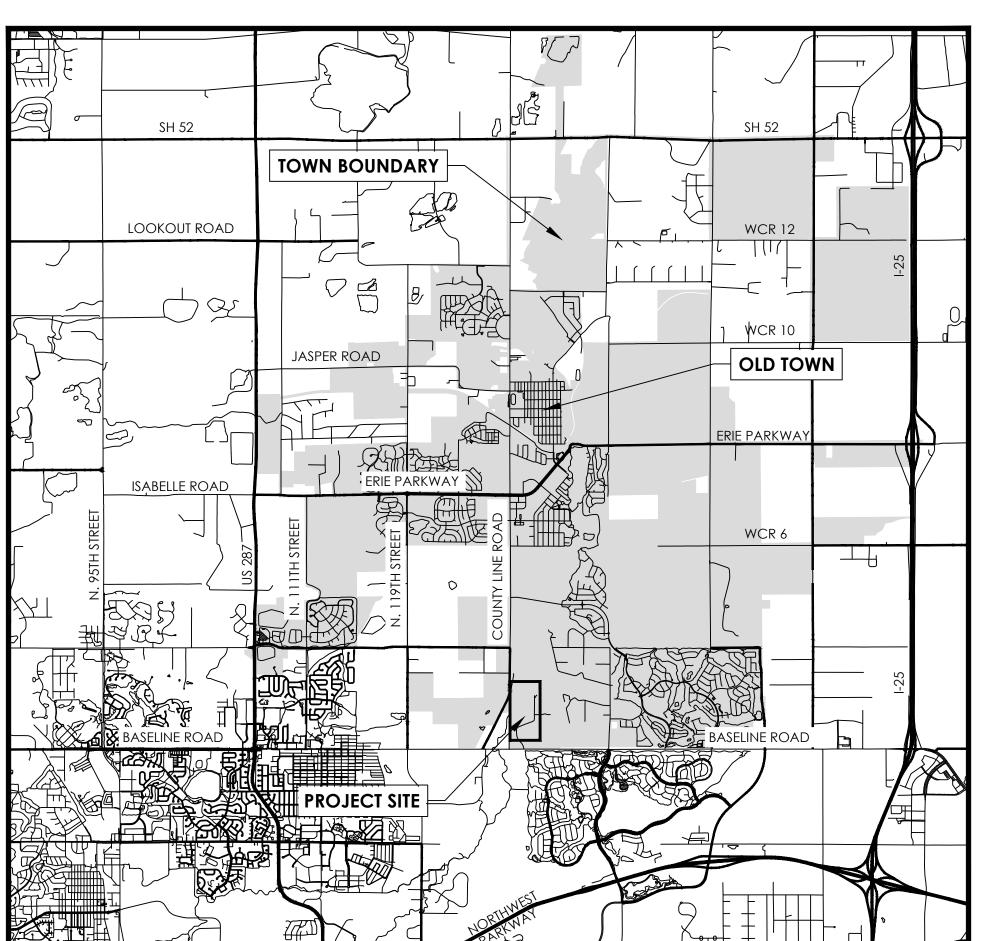
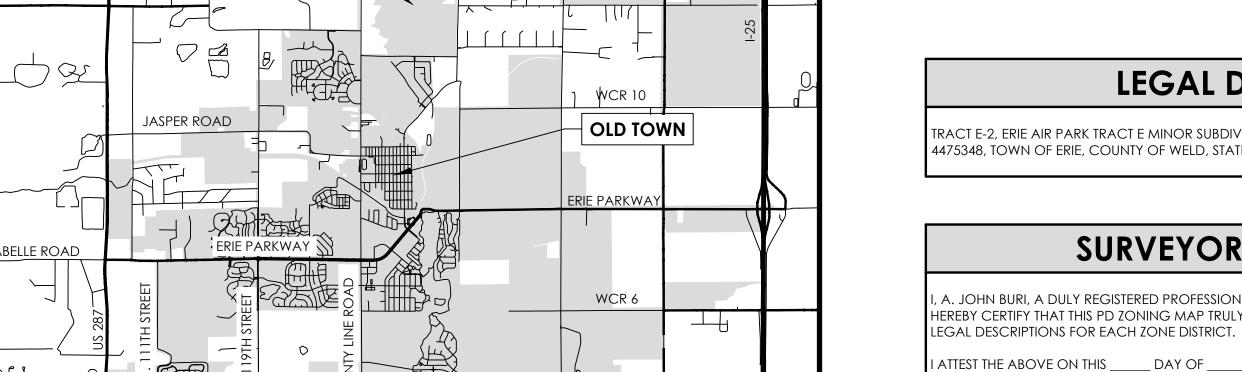
LOT 1 ERIE AIR PARK REPLAT D PD ZONING MAP

LOCATED IN THE SOUTHWEST QUARTER OF SECTION 31, TOWNSHIP 1 NORTH RANGE 68 WEST OF THE 6TH P.M. TOWN OF ERIE, COUNTY OF WELD, STATE OF COLORADO AREA = 10.340 ACRESPUD-001122-2019





SHEET INDEX COVER SHEET ZONING MAP



LEGAL DESCRIPTION

TRACT E-2, ERIE AIR PARK TRACT E MINOR SUBDIVISION, A PLAT RECORDED ON 03/22/19 AT RECEPTION NO

SURVEYOR'S CERTIFICATE A. JOHN BURI, A DULY REGISTERED PROFESSIONAL LAND SURVEYOR IN THE STATE OF COLORADO, DO HEREBY CERTIFY THAT THIS PD ZONING MAP TRULY AND CORRECTLY REPRESENTS THE ABOVE DESCRIBED 24302 A. JOHN BURI, PLS FOR AND ON BEHALF OF SCOTT, COX & ASSOCIATES, INC. COLORADO REGISTERED PROFESSIONAL LAND SURVEYOR 24302

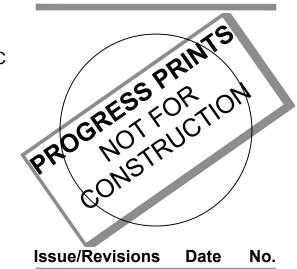
BOARD OF TRUSTEES CERTIFICATE
S PD ZONING MAP IS TO BE KNOWN AS "LOT 1 ERIE AIRPARK REPLAT D PD ZONING MAP" AND IS PROVED AND ACCEPTED BY ORDINANCE NO, PASSED AND ADOPTED AT A MEETING OF EBOARD OF TRUSTEES OF ERIE, COLORADO, HELD ON, 20, 20
YOR
TEST:
WN CLERK

CLERK & RECORDER CERTIFICATE
STATE OF COLORADO)
COUNTY OF WELD)
I HEREBY CERTIFY THAT THIS PD ZONING MAP WAS FILED IN MY OFFICE ON THIS DAY OF, 20 A.D. AND WAS RECORDED AT RECEPTION NUMBER
WELD COUNTY CLERK AND RECORDER



DENVER zach@nassardevelopment.com 303.775.8522

Consultant



Project Information

R

Sheet Information

COVER SHEET

PD SUBMITTAL 05/21/2021

2019.xx

Nassar Project:

Sheet Number:

NOTES

THE BASIS OF BEARINGS IS THE NORTH LINE OF THE SW 1/4 OF SECTION 31, T1N, R68W OF THE 6TH P.M

THIS PD ZONING MAP MODIFIES THE USES SET FORTH IN THE TOWN OF ERIE UNIFIED DEVELOPMENT CODE (UDC) AS PROVIDED FOR IN SECTION 10.3.1. THE PURPOSE OF THE PD ZONING MAP IS TO

THE TABLE OF PERMITTED USES IN THE UDC FOR THE UNDERLYING ZONE DISTRICT(S) SHALL GOVERN

IN THE EVENT THAT THERE IS ANY DISCREPANCY BETWEEN THE UDC AND THIS PD, THE PD SHALL CONTROL. ANY PROVISIONS THAT ARE NOT SPECIFICALLY ADDRESSED IN THIS PD ZONING MAP SHALL COMPLY WITH THE UDC. IN INSTANCES WHERE THIS PD DOES NOT COVER SPECIFIC

USE STANDARDS

FOLLOWING USES SHALL BE PERMITTED IN THE LOT 1 ERIE AIR PARK REPLAT D PD ZONE DISTRICT AS DEFINED

DEVELOPMENT PROVISIONS, THE UDC SHALL GOVERN UTILIZING THE AP ZONE DISTRICT.

ALL USES PERMITTED IN THE AP ZONE DISTRICT ARE PERMITTED WITHIN THIS PD. IN ADDITION, THE

THE FOLLOWING USES, AS DEFINED IN THE TOWN OF ERIE UNIFIED DEVELOPMENT CODE, SHALL BE

REVIEWED PURSUANT TO THE SPECIAL REVIEW USE PROCESS AND APPROVAL CRITERIA:

CONTRACTOR'S SHOP WITH EXTERIOR STORAGE OR STORAGE YARD

ONLY ADD USE STANDARDS TO THE PROPERTY.

PERMITTED USES BY RIGHT

AVIATION MUSEUM

INDUSTRIAL, LIGHT

SPECIAL REVIEW USE

MUSEUM

REPAIR SHOP

IN THE TOWN OF ERIE UNIFIED DEVELOPMENT CODE.

CONTRACTOR'S SHOP, INTERIOR ONLY

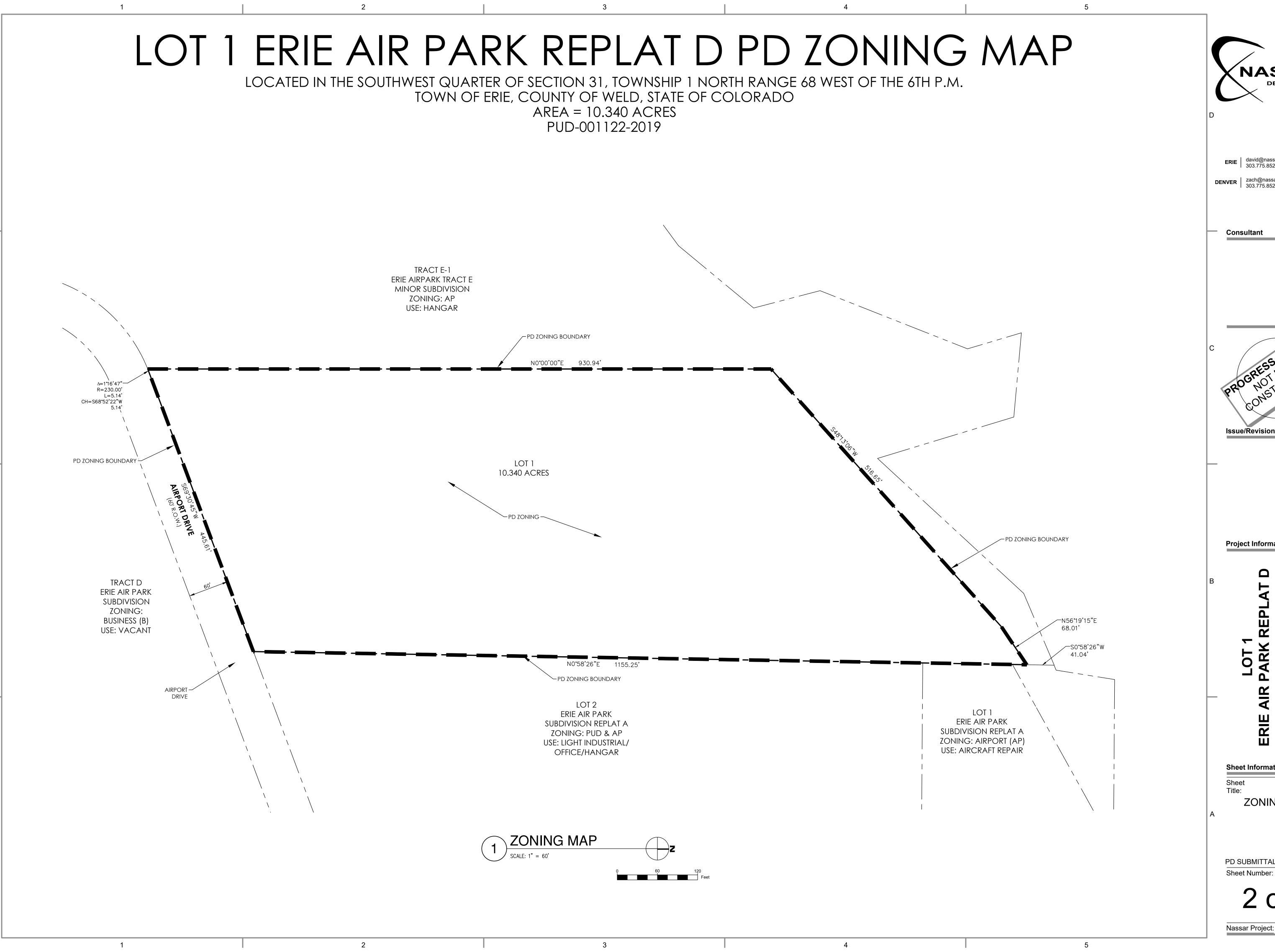
LIGHT MANUFACTURING, GENERAL

COMMERCIAL AMUSEMENT, INDOOR

MINI-WAREHOUSE/SELF STORAGE

LIGHT EQUIPMENT SALES, SERVICE AND RENTAL

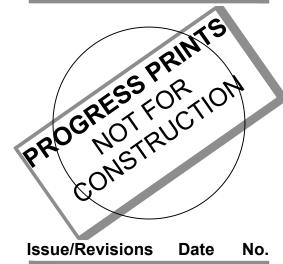
THE PROPERTY UNLESS OTHERWISE ALTERED OR MODIFIED BY THIS PD.





DENVER zach@nassardevelopment.com 303.775.8522

Consultant



Project Information

REPI

Sheet Information

ZONING MAP

PD SUBMITTAL 05/21/2021

2019.xx

Nassar Project: